

Review of ICRAN-MAR Watershed Modeling Outputs for Belize











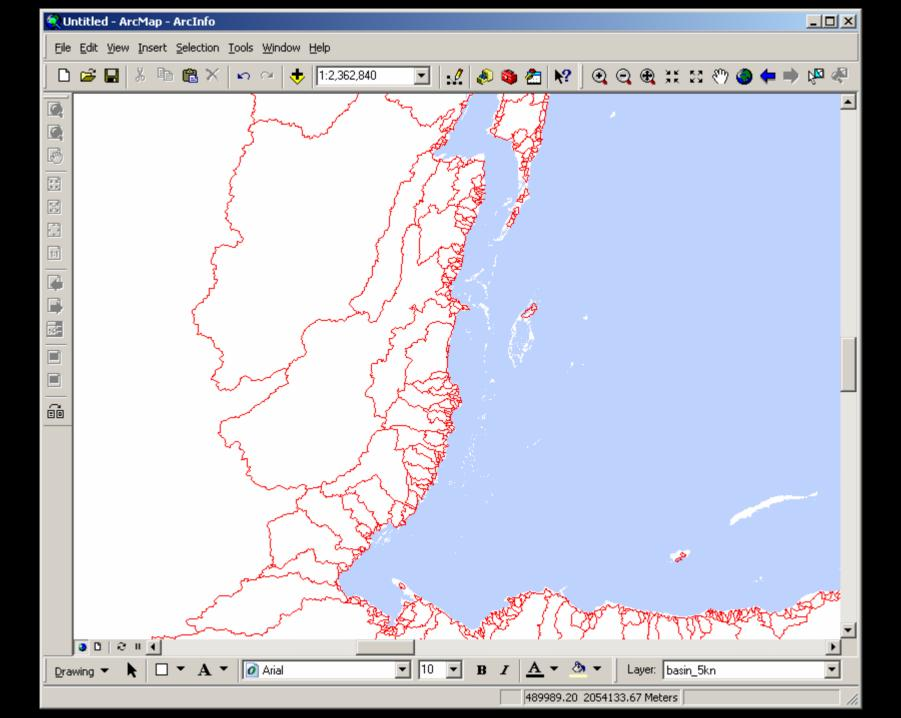


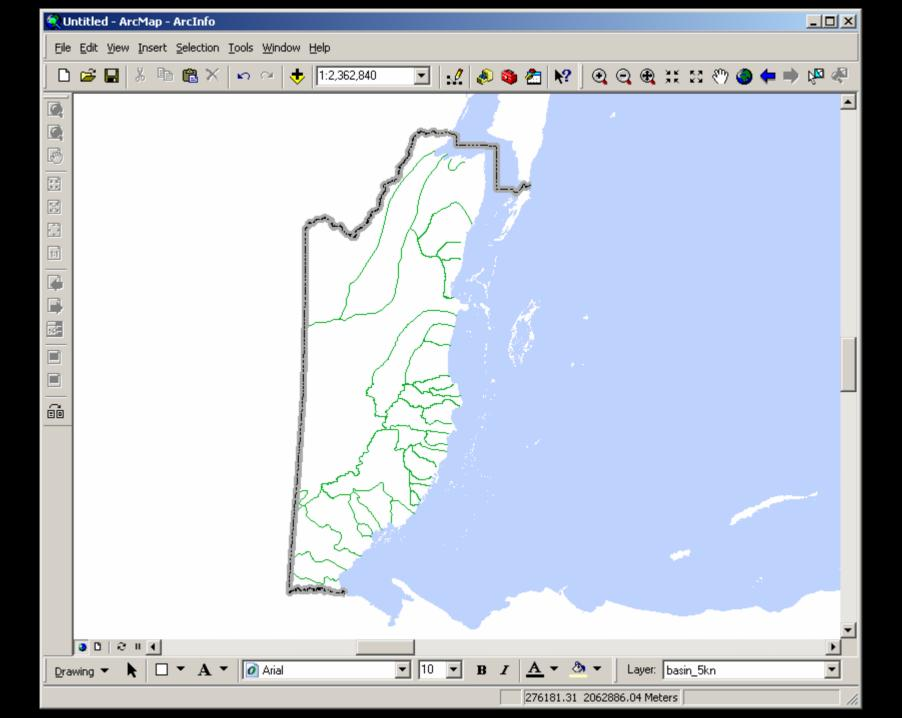
Results of Belize Expert Review

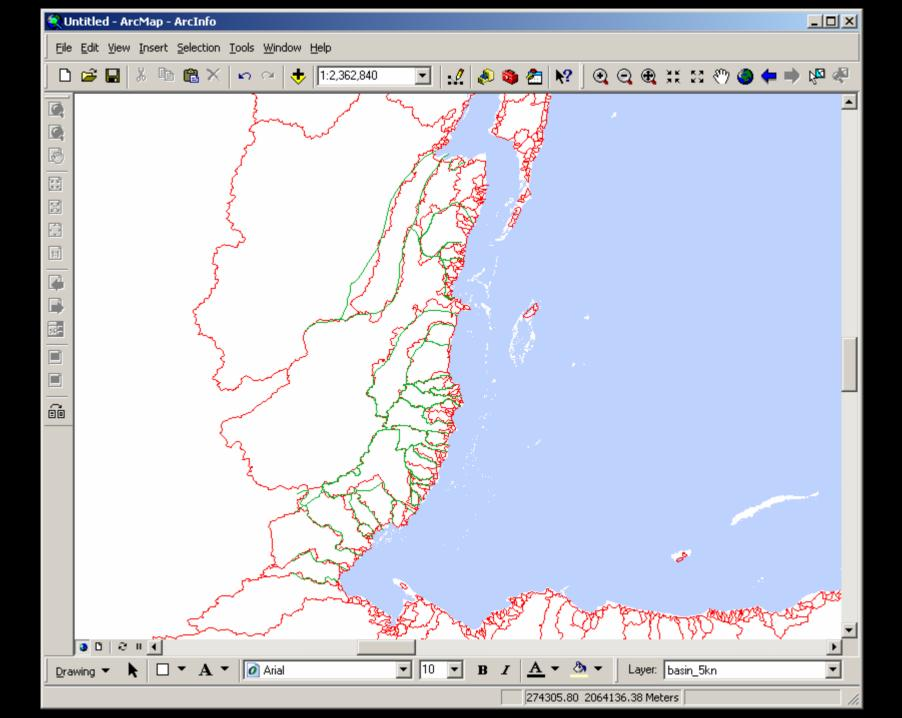
- 1. **Overall**, project results good and reveal worthwhile / critical investment of effort
- 2. Watershed boundaries look good, but must be redrawn to reflect only the 18 major watersheds of Belize
 3. N-SPECT outputs need to be explored further /

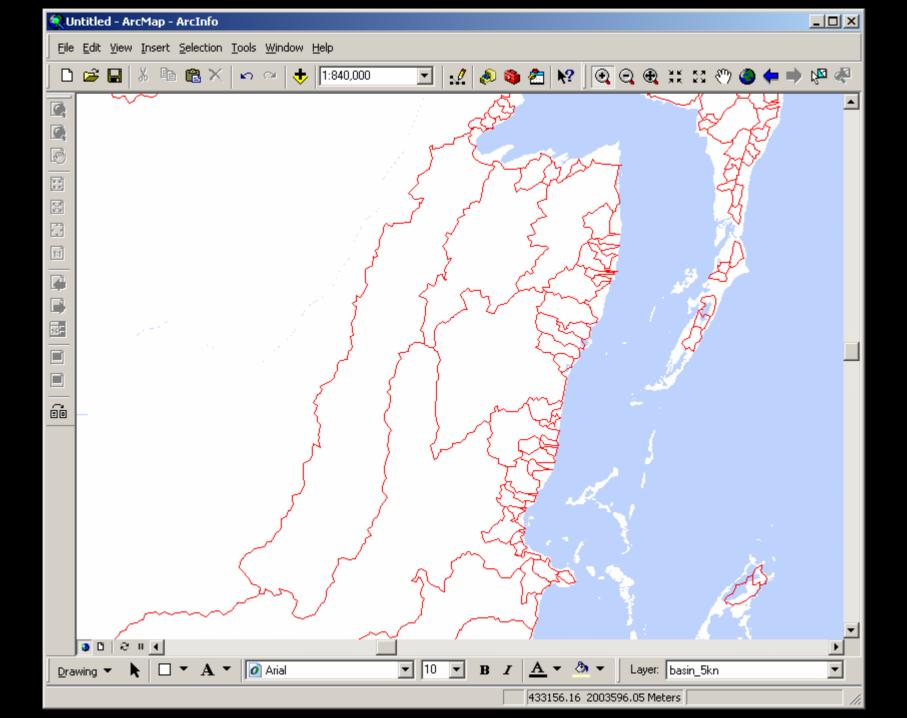
validated

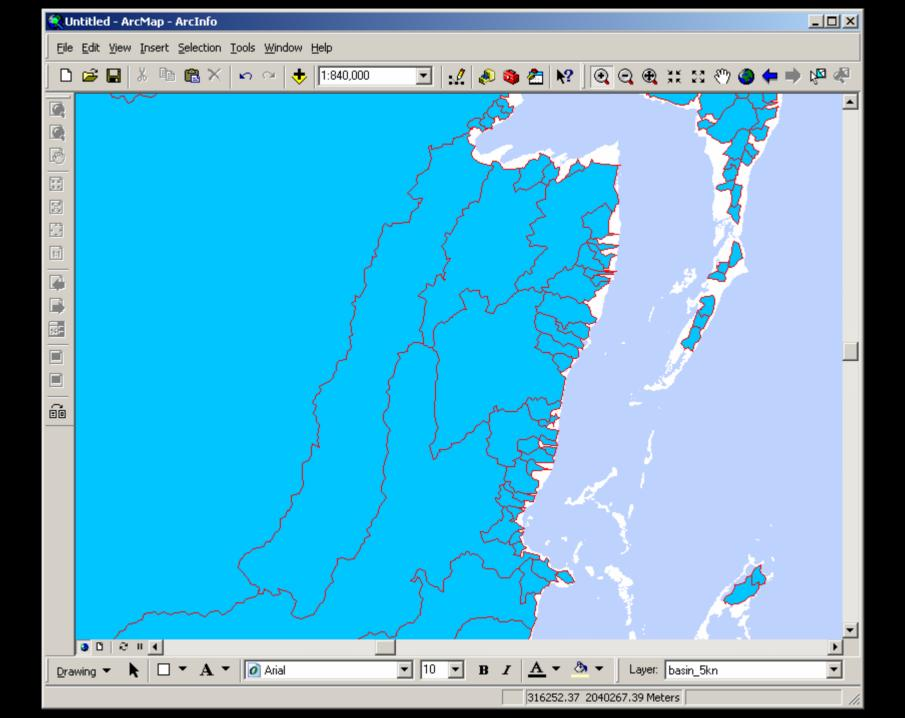
- 4. Land Use scenarios group would like to know more about how scenario narratives translated to IMAGE 2 outputs (i.e. black box)
- **5.** Numerous possible applications of project outputs (*e.g. overall land use planning; reporting to UNFCCC / UNCCD*)











Belize Expert Review Panel

- 1. Ramon Frutos, Hydrology-Meteorology Department
- 2. Aldo Cansino, Department of the Environment
- 3. Ramon Carcamo, Fisheries Department
- 4. Marion Cayetano, Galen University
- 5. Roy Polonio, Toledo Institute for Devt. & Environment
- 6. Ivis Chan, Belize Audubon Society
- 7. Julianne Robinson, The Nature Conservancy
- 8. Sergio Hoare, Wildlife Conservation Society
- 9. Emil Cherrington, CATHALAC